Unit Title: Reflecting Culture through Art -

Personal Maps

INSTRUCTIONAL UNIT AUTHORS

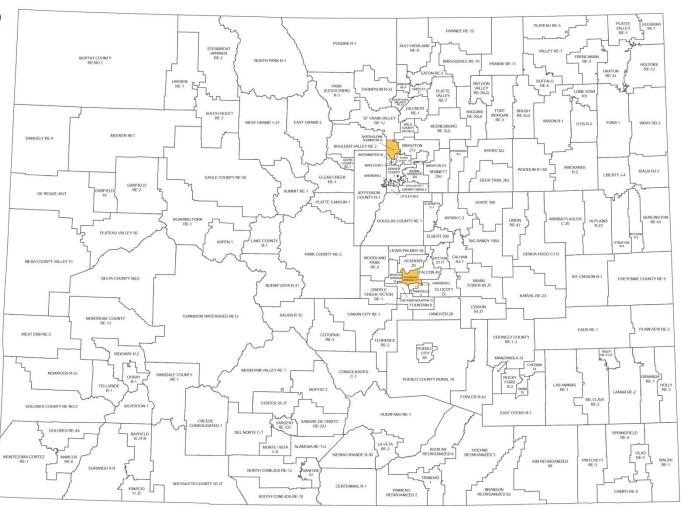
Adams 12 Five Star District
Debbie Brooks

Colorado State University Patrick Fahey, PhD

BASED ON A CURRICULUM OVERVIEW SAMPLE AUTHORED BY

Colorado Springs School District
Anne Dunn

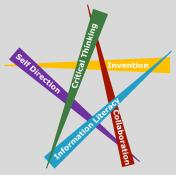
Colorado State University
Patrick Fahey, PhD



This unit was authored by a team of Colorado educators. The template provided one example of unit design that enabled teacherauthors to organize possible learning experiences, resources, differentiation, and assessments. The unit is intended to support teachers, schools, and districts as they make their own local decisions around the best instructional plans and practices for all students.

Content Area	Visual Arts	Grade Level	4 th Grade		
Course Name/Course Code					
Standard	Grade Level Expectations (GLE)	GLE Code			
Observe and Learn to Comprehend	Artists and viewers determine artistic intent by comparing and corfeatures of art and design	VA09-GR.4-S.1-GLE.1			
	2. Works of art articulate and express different points of view	2. Works of art articulate and express different points of view			
	3. Artists, viewers and patrons respond to works of art using inference	VA09-GR.4-S.1-GLE.3			
2. Envision and Critique to	1. The critique process informs judgments about artistic and aesthetic merits in works of art			VA09-GR.4-S.2-GLE.1	
Reflect	2. The processes and philosophies of art and design inform interpreta	VA09-GR.4-S.2-GLE.1			
3. Invent and Discover to	1. Use media to express and communicate ideas about an issue of personal interest			VA09-GR.4-S.3-GLE.1	
Create	2. Materials and processes can be used in traditional, unique, and inv	VA09-GR.4-S.3-GLE.2			
4. Relate and Connect to	Viewers and patrons make personal meaning and infer artistic intent			VA09-GR.4-S.4-GLE.1	
Transfer	2. Historical time periods and cultural settings are interpreted in wor	VA09-GR.4-S.4-GLE.2			

Colorado 21st Century Skills



Critical Thinking and Reasoning: Thinking

Deeply, Thinking Differently

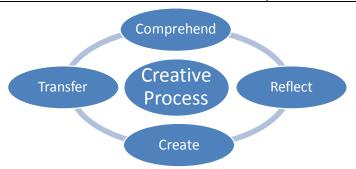
Information Literacy: Untangling the Web

Collaboration: Working Together, Learning

Together

Self-Direction: Own Your Learning

Invention: Creating Solutions



The Colorado Academic Standards for Visual Arts are not intended to be taught in a linear (checklist of coverage) fashion, but rather should be implemented as a cyclical creative process. Each unit within this sample blueprint intentionally includes standards from all four visual arts standards to illustrate this process-based philosophy.

Unit Titles	Length of Unit/Contact Hours	Unit Number/Sequence
Reflecting Culture through Art-Personal Maps	Instructor Choice	Instructor Choice

Unit Title	Reflecting Culture through Art		Length of Unit	Instructor Choice
Focusing Lens(es)	Identity	Standards and Grade Level Expectations Addressed in this Unit	VA09-GR.4-S.1-GLE.1, VA09-GR.4-S.1 VA09-GR.4-S.2-GLE.2 VA09-GR.4-S.3-GLE.1, VA09-GR.4-S.3 VA09-GR.4-S.4-GLE.1, VA09-GR.4-S.4	3-GLE.2
Inquiry Questions (Engaging- Debatable):	 Why do various cultures experience art differently? (VA09-GR.4-S.1-GLE.1,2,3) and (VA09-GR.4-S.2-GLE.2) and (VA09-GR.4-S.3-GLE.1) and (
Unit Strands	Comprehend/Reflect/Create/Transfer			
Concepts	Composition (i.e., pattern, symmetry, organic shapes), Expressive Features And Characteristics (ie. motif), Artistic Expression, Theme, Artist Materials, Cultural and Historical Traditions			

Generalizations	Guiding Questions			
My students will Understand that	Factual	Conceptual		
Culture and historical traditions inform themes found in works of art. (VA09-GR.4-S.1-GLE.1,2,3) and (VA09-GR.4-S.2-GLE.2) and (VA09-GR.4-S.3-GLE.1) and (VA09-GR.4-S.4-GLE.1,2)	What are cultural or historical traditions of a specific culture? What works of art exemplify culture or historical themes?	Why are cultural styles and motifs (repetitive patterns) dependent on where an artist lives? Do artists influence other artists? Explain.		
The availability of materials, tools and technology can determine perceived value in cultural works of art. (VA09-GR.4-S.1-GLE.3-EO.a) and (VA09-GR.4-S.2-GLE.2-EO.b,c) and (VA09-GR.4-S.3-GLE.1,.2) and (VA09-GR.4-S.4-GLE.1,2)	What are some examples of historical or cultural works of art that are considered valuable? What type of materials might an artist use in creating a painting? Sculpture? Installation? What kinds of craft traditions are present in our culture?	How can art tools and materials change over time? How does the availability of art materials affect the value of an art form? How do artists make choices about the tools and materials they might use for a work of art? Why do cultures appreciate craft differently?		
Changing cultural traditions often gives rise to new forms of artistic expression. (VA09-GR.4-S.1- GLE.1,2,3) and (VA09-GR.4-S.2-GLE.1,2) and (VA09-GR.4-S.3-GLE.1,2) and (VA09-GR.4-S.4-GLE.1,2)	How has technology changed the way we make art?	Why does art change from one artistic period to another?		

Colorado Teacher-Authored Sample Instructional Onit					
Critical Content: My students will Know	Key Skills: My students will be able to (Do)				
 Examples of how artists are recognized for their contributions to cultural traditions (i.e., Latin: Rivera, Aida, African: Angela Asberry, Folk Art: Oaxaca artists) (VA09-GR.4-S.1-GLE.3-EO.b and (VA09-GR.4-S.2-GLE.2-EO.c,d) and (VA09-GR.4-S.3-GLE.2) and (VA09-GR.4-S.4-GLE.1,2) Examples of how a culture can affect another culture's artistic development (i.e., Folk Art) (VA09-GR.4-S.1- GLE.1,2,3) and (VA09-GR.4-S.2-GLE.1,2) and (VA09-GR.4-S.3-GLE.1,2) and (VA09-GR.4-S.4-GLE.1,2) Ways that expressive features & characteristics of art (i.e., pattern, symmetry, organic shapes) are employed with cultural intent (VA09-GR.4-S.1- GLE.1,2,3) and (VA09-GR.4-S.2-GLE.1,2) and (VA09-GR.4-S.3-GLE.1,2) and (VA09-GR.4-S.4-GLE.1,2) The available materials, tools and technology artists use to create works of art (VA09-GR.4-S.1-GLE.1,2) Ways that expressive features & characteristics as well as materials and tools can define creative outcome. (VA09-GR.4-S.1-GLE.1,2,3) and (VA09-GR.4-S.2-GLE.1,2) and (VA09-GR.4-S.3-GLE.1,2) and (VA09-GR.4-S.3-GLE.1,2) 	 Use expressive features and characteristics to describe and create culturally informed art. (VA09-GR.4-S.1-GLE.3-EO.b and (VA09-GR.4-S.2-GLE.2) and (VA09-GR.4-S.3-GLE.2) and (VA09-GR.4-S.4-GLE.1,2) Create art using materials and techniques necessary to convey an intended meaning/purpose. (VA09-GR.4-S.1-GLE.1,2,3) and (VA09-GR.4-S.2-GLE.1,2) and (VA09-GR.4-S.3-GLE.1,2) and (VA09-GR.4-S.3-GLE.1,2) and (VA09-GR.4-S.3-GLE.1,2) and (VA09-GR.4-S.1-GLE.3-EO.b and (VA09-GR.4-S.2-GLE.2-EO.c,d) and (VA09-GR.4-S.3-GLE.2) and (VA09-GR.4-S.1-GLE.3-EO.b and (VA09-GR.4-S.2-GLE.2-EO.c,d) and (VA09-GR.4-S.3-GLE.2) and (VA09-GR.4-S.1-GLE.3-EO.b and (VA09-GR.4-S.2-GLE.2-EO.c,d) and (VA09-GR.4-S.3-GLE.2) and (VA09-GR.4-S.3-GLE.1,2) Describe how the intended meaning and purpose for a work of art is dependent on culture. (VA09-GR.4-S.1-GLE.1,2,3) and (VA09-GR.4-S.2-GLE.1,2) and (VA09-GR.4-S.3-GLE.1,2) and (VA09-GR.4-S.3-GLE.1,2) 				

Critical Language: includes the Academic and Technical vocabulary, semantics, and discourse which are particular to and necessary for accessing a given discipline. EXAMPLE: A student in Language Arts can demonstrate the ability to apply and comprehend critical language through the following statement: "Mark Twain exposes the hypocrisy of slavery through the use of satire."				
A student inability to apply and comp through the following sta	rehend critical language	Cultural identity is expressed through art works that are built from traditions, available tools and resources, and changing needs throughout time.		
Academic Vocabulary:	Academic Vocabulary: Tradition, culture, embellishment, theme, compare and contrast			
Technical Vocabulary:	Expressive features and characteristics of art, organic shape, motif, symmetry			

Unit Description:	In this unit, students will connect the elements of personal culture and tradition through self-portraiture and map rendering. Students will be asked to reflect upon their own cultural identity and/or traditions through researching geographical elements and discussion of the influence of geography on personal identity. Students will analyze how individuals and communities express their cultural identity through works of art. This unit culminates in a final project asking students to tell their own personal story through a "Self Portrait as Map" final artwork.				
Considerations:	As a unit focusing on personal identity through the cultural and historical perspective related to geography, it is important to ensure students understand the context of how/why some cultures may have similarities and differences. It should also be clear that a final self-portraiture piece does not have to be a face. The idea of a self-portrait in this context is to build a piece of art that "maps the artist's personal story" which may or may not include their face. When technology is referred to in this unit, a broad definition of technology (beyond electronics) should be applied within the context of the culture being studied such as architecture, artistic techniques, agricultural techniques etc. Teachers are encouraged to include examples of contemporary art and/or art that incorporate blended cultural traditions when using artifacts and examples.				
Unit Generalizations					
Key Generalization:	Culture and historical traditions inform themes found in works of art				
Supporting	The availability of materials, tools and technology can determine perceived value in cultural works of art				
Generalizations:	Changing cultural traditions often give rise to new forms of artistic expression				

Performance Assessment: The caps	Performance Assessment: The capstone/summative assessment for this unit.					
Claims: (Key generalization(s) to be mastered and demonstrated through the capstone assessment.)	Culture and historical traditions inform themes found in works of art					
Stimulus Material: (Engaging scenario that includes role, audience, goal/outcome and explicitly connects the key generalization)	You are a promising new artist that has been invited to show your work in an exhibition titled: Self-Portrait as Map. Your artwork, drawing inspiration from the idea of maps, must "tell your story" for the viewers of the show. Your artwork should reveal details from your culture and/or historical traditions, where you are from, likes and dislikes, as well as your future ambitions.					
Product/Evidence: (Expected product from students)	Students will work individually to determine an organized, purposeful, exhibit-ready artwork. They will use visual cues to reflect knowledge of their personal culture, tradition, geographical influences, and other personal contexts shared through self-portraiture. The students will create a text panel description explaining their map as a narrative "map key". Students should be evaluated on their artwork and narrative description related to artistic elements used, accuracy of skills and techniques as well as reasoning for the use of expressive features and characteristics of art within the artwork.					
Differentiation: (Multiple modes for student expression)	 Students may: Embed other "map elements" such as; a compass rose indicating metaphorical directions within their piece. Include use of primary languages within the piece or within the text description. Provide a narrative that compares and contrasts their self-portraiture map to a more traditional geographical map Provide an analytical essay that argues the pros and cons of an artistic rendering map making process to a cartographers requirements in map making Offer additional map-based art making such as: mapping the imagination or mapping the creative process These artworks can be developed using a multitude of media including but not limited to technology-based, 2-dimensional and 3-dimensional etc. 					

Texts for independent reading or for class read aloud to support the content			
Informational/Non-Fiction	Fiction		
Personal Geographies: Explorations in Mixed-Media Mapmaking-Jill K. Berry From Here to There: A Curious Collection-Hand Drawn Map Association An Atlas of Radical Cartography-Avery Gordon The Map Book-Peter Barber Strange Maps: An Atlas of Cartographic Curiosities —Frank Jacobs Map Art Lab: 52 Exciting Art Explorations in Mapmaking, Imagination, and Travel (Lab Series) —Jill K. Berry You Are Here: Personal Geographies and Other Maps of the Imagination-Katharine Harmon The Map As Art: Contemporary Artists Explore Cartography-Katharine Harmon, The Art of the Map: An Illustrated History of Map Elements and Embellishments- Dennis Reinhartz On the Map: A Mind-Expanding Exploration of the Way the World Looks- Simon Garfield Maps of the Imagination: The Writer as Cartographer- Peter Turchi	Quiet Art- Mark Kashman Me on the Map- Joan Sweeney (280L Lexile Level) Everything Sings: Maps for a Narrative Atlas-Denis Wood Follow That Map: A First Book of Mapping Skills-Scott Ritchie (590L Lexile Level) As The Crow Flies: A First Book of Maps-Gail Hartman (320L Lexile Level)		

Ong	going Disciplin	ne-Specific Learning Experiences		Ongoing Discipline-Specific Learning Experiences				
1.	Description:	Think/Research like an Artist- Gain an understanding of the art world through analyzing the use of visual characteristics in art	Teacher Resources:	8 Studio Habits of Mind - Lois Hetland http://www.everyarteverychild.org/assessment/studiohabits.html (Every Art, Every Child website features the Studio Habits) http://www.indiana.edu/~mathers/Tops.pdf (Presentation on teaching with objects and photographs) http://www.pzartfulthinking.org/index.php (Artful Thinking- Harvard Universities site for thinking routines and other helpful resources to "support thoughtful learning – in the arts, and across school subjects") http://www.pz.gse.harvard.edu/art works for schools.php (Harvard's Project Zero ArtWorks for Schools resource designed to develop high-level thinking in and through the arts) http://www.pinterest.com/traart1/art-critique/ (Pinterest page with a variety of ideas to incorporate arts critique into a classroom)				
			Student Resources:	Art materials, journals and images appropriate for art experience exploration				
	Skills:	Observe and reflect like an artist- Identify characteristics, use descriptive language, sorting, compare and contrast works of art across time and cultures	Assessment:	Throughout the unit students will use journaling and sketchbooks to reflect upon the creative process utilized in art making.				

2.	Description:	Think/Research like an Artist- Gain an understanding of the art world	Teacher Resources:	See text and ongoing resources above
	through analyzing the use of visual characteristics in map making		Student Resources:	Art materials and images appropriate for art experience and self-expression
	Skills:	Observe and reflect like an artist- Identify characteristics, use descriptive language, sorting, Compare and contrast works of art across time and cultures	Assessment:	Students will generate group and individual lists, concept maps, critiques and other anaylitical documents. http://www.pzartfulthinking.org/index.php (Artful Thinking- Harvard Universities site for thinking routines and other helpful resources to "support thoughtful learning – in the arts, and across school subjects") http://www.pz.gse.harvard.edu/art works for schools.php (Harvard's Project Zero ArtWorks for Schools resource designed to develop high-level thinking in and through the arts) http://www.pinterest.com/traart1/art-critique/ (Pinterest page with a variety of ideas to incorporate arts critique into a classroom)
3.	3. Description: Stretch and explore like an artist- Make connections and inferences		Teacher Resources:	Variety of books and resources (see Texts for Classroom Support section)
		about how the availability of materials, tools and technology determine the art created by a culture.	Student Resources:	Tools and materials, time and space
	Skills:	Describe how artistic characteristics are dependent upon culture: time, geography, purpose, natural resources, etc.	Assessment:	Students will use a teacher created list (or create their own) of artistic characteristics such as culture, time, geography, purpose, natural resources, etc. to develop art making ideas. https://www.ocps.net/cs/ese/support/curriculum/Documents/A%20Checklist%20for%20Everything%20Book.pdf (Compilation of observation checklists)

Prior Knowledge and Experiences

These ongoing learning experiences build upon a presumed (student) ability to function responsibly and safely in an art studio environment to include the appropriate use of tools and materials. Students will be encouraged to use descriptive vocabulary and persist through art making. Successful learning will draw upon grade level knowledge of and ability to use the expressive features and characteristics of art.

Learning Experiences # 1 – 10 Instructional Timeframe: Instructor's Choice

Learning Experience # 1

The teacher may present students with different types of maps (e.g., road, weather/climate, political, thematic, geographic/physical, economic/resource, and topographic maps) so that students can compare and contrast the different purposes for maps.

Generalization Connection(s):	Culture and historical traditions inform themes found in works of art The availability of materials, tools and technology can determine perceived value in cultural works of art			
Teacher Resources:	Various map examples: Road, weather/climate, political, thematic, geographic/physical, economic/resource, and topographic found on-line and at local resources Me on the Map- Joan Sweeney (280L Lexile Level) Everything Sings: Maps for a Narrative Atlas-Denis Wood Follow That Map: A First Book of Mapping Skills-Scott Ritchie (590L Lexile Level) As The Crow Flies: A First Book of Maps-Gail Hartman (320L Lexile Level) http://www.youtube.com/watch?v=dldHalRY-hy (YouTube video with easy to understand various maps, a bit of the history of maps and ideas regarding their importance)			
Student Resources:	N/A			
Assessment:	Students will begin a reflection journal and begin to determine the different purposes for maps through listing and categorizing various map elements and purposes. http://www.abcteach.com/free/p/port_26pt_line_story.pdf (Blank, lined paper with room for illustrations/visuals-great for journal entries)			
Differentiation:	Access (Resources and/or Process)	Expression (Products and/or Performance)		
(Multiple means for students to access content and multiple modes for student to express understanding.)	http://www.eduplace.com/graphicorganizer/pdf/wheel_eng.p df (Describing word wheel)	Students may work in groups to generate lists and purposes of maps Students may use graphic organizer for building key describing words Students may be given real map to explore, tactile- similar to one being shown to class		
Extensions for depth and complexity:	Access (Resources and/or Process)	Expression (Products and/or Performance)		
	http://gwydir.demon.co.uk/jo/mosaic/ (Interactive tool for creating a mosaic) http://www.fotor.com/features/collage.html (Online tool for creating a collage)	Students may become the team lead during group work Students may present a collage or mosaic of map attributes		

Critical Content:	 Cultural and historical traditions related to masks Styles and motifs (repetitive patterns) found in maps Cultural influences symbolized in maps
Key Skills:	 Use expressive features and characteristics to describe culturally informed art Compare and contrast attributes
Critical Language:	Culture, attributes, geography, elements and principles in art, traditions, purpose, intention, characteristics, function, motif, biome

Learning Experience # 2		
The teacher may use an artistic map rendering (e.g., Colorado Department of Education's Colorado Map) so that students can begin to consider the similarities and differences between an artistic rendering of a map and a traditional map.		
Generalization Connection(s):	Culture and historical traditions inform themes found in works of art The availability of materials, tools and technology can determine perceived value in cultural works of art	
Teacher Resources:	images)	olorado Map artwork) d-map-books/ (Site with book recommendations and artistic map ng-sings-david-wood/ (Site with a good overview of the Everything estion of maps as artistry vs. cartography point of view)
Student Resources:	http://www.cde.state.co.us/coarts/artsinaction (Open source Coarts/artsinaction)	olorado Map artwork)
Assessment:	Students will create a group Venn diagram generated from the i artistic map rendering and traditional maps, including map t http://www.readwritethink.org/files/resources/interactives/ver	erminology.
Differentiation:	Access (Resources and/or Process)	Expression (Products and/or Performance)
(Multiple means for students to access content and multiple modes for student to express understanding.)	Students may complete a list of map attributes partially created by teacher: compass rose, key, scale etc. Students may label parts of traditional and artist's rendering of a map http://blog.worldlabel.com/free-printable-labels-gallery (printable label downloads)	Students may give verbal observations of similarities and differences to a partner Students may use pre-populated labels to describe map attributes.
Extensions for depth and complexity:	Access (Resources and/or Process)	Expression (Products and/or Performance)
	N/A	Students may design a map with a particular purpose

Critical Content:	 Tools, materials, and technology support artists to create works of art Examples of how a culture can effect another culture's artistic development
Key Skills:	 Use expressive features and characteristics to describe and create culturally informed art Compare and contrast works of art across time and cultures Describe how intended meaning and purpose for a work of art is dependent on culture
Critical Language:	Artistic rendering, cartography, map elements, culture, traditions, themes, ethnicity, curator, museum, exhibit, attributes, folk art

Learning Experience # 2

The teacher may present students with different types of maps (e.g., road, weather/climate, political, thematic, geographic/physical, economic/resource, and topographic maps) so that students can compare and contrast the different purposes for maps.

Generalization Connection(s):	Culture and historical traditions inform themes found in works of art The availability of materials, tools and technology can determine perceived value in cultural works of art	
Teacher Resources:	Various map examples: Road, weather/climate, political, thematic, geographic/physical, economic/resource, and topographic found on-line and at local resources Me on the Map- Joan Sweeney (280L Lexile Level) Everything Sings: Maps for a Narrative Atlas-Denis Wood Follow That Map: A First Book of Mapping Skills-Scott Ritchie (590L Lexile Level) As The Crow Flies: A First Book of Maps-Gail Hartman (320L Lexile Level) http://www.youtube.com/watch?v=dldHalRY-hY (YouTube video with easy to understand various maps, a bit of the history of maps and ideas regarding their importance)	
Student Resources:	N/A	
Assessment:	Students will begin a reflection journal and begin to capture the different purposes for maps through listing and categorizing various map elements and purposes. http://www.abcteach.com/free/p/port 26pt line story.pdf (Blank, lined paper with room for illustrations/visuals-great for journal entries)	
Differentiation:	Access (Resources and/or Process)	Expression (Products and/or Performance)
(Multiple means for students to access content and multiple modes for student to express understanding.)	http://www.eduplace.com/graphicorganizer/pdf/wheel_eng.p df (Describing word wheel)	Students may work in groups to generate lists and purposes of maps Students may use graphic organizer for building key describing words Students may be given real map to explore, tactile- similar to one being shown to class

Extensions for depth and complexity:	Access (Resources and/or Process)	Expression (Products and/or Performance)
	http://gwydir.demon.co.uk/jo/mosaic/ (Interactive tool for creating a mosaic) http://www.fotor.com/features/collage.html (Online tool for creating a collage)	Students may become the team lead during group work Students may present a collage or mosaic of map attributes
Critical Content:	 Cultural and historical traditions related to masks Styles and motifs (repetitive patterns) found in maps Cultural influences symbolized in maps 	
Key Skills:	 Use expressive features and characteristics to describe culturally informed art Compare and contrast attributes 	
Critical Language:	Culture, attributes, geography, elements and principles in art, traditions, purpose, intention, characteristics, function, motif, biome	

Learning Experience #3

The teacher may discuss (using maps from previous experience and resources) the use and purpose of legends and symbols found on maps so that students can begin to discern how map makers and artists use icons and images to communicate. (e.g., to represent places, resources, items of interests, land forms)

to represent process, researces, recine or medicate, rame re-	
Generalization Connection(s):	Culture and historical traditions inform themes found in works of art The availability of materials, tools and technology can determine perceived value in cultural works of art
Teacher Resources:	Various room map examples: existing classroom map examples Me on the Map- Joan Sweeney (280L Lexile Level) Everything Sings: Maps for a Narrative Atlas-Denis Wood Follow That Map: A First Book of Mapping Skills-Scott Ritchie (590L Lexile Level) http://events.nationalgeographic.com/events/special-events/giant-traveling-maps/ (National Geographic site with information on renting a giant traveling floor map) http://education.nationalgeographic.com/education/?ar a=1 (National Geographic site with mapping resources and videos on Geo-Literacy) http://www.youtube.com/watch?v=Otc15CP2gFk (YouTube video illustrating a classroom's map making process and activity)
Student Resources:	N/A
Assessment:	Students will create a simple traditional map of the classroom with legend to identify the location of learning resources and supplies in the room. Students will use their journal to sketch the classroom map once it is completed. http://www.abcteach.com/free/p/port_26pt_line_story.pdf (Blank, lined paper with room for illustrations/visuals-great for journal entries)

Differentiation: (Multiple means for students to access content and multiple modes for student to express understanding.)	Access (Resources and/or Process)	Expression (Products and/or Performance)
	http://www.pinterest.com/emilylucas/classroom-maps/ (Pinterest site with classroom maps ideas)	Students may fill in details a pre-drawn classroom map
Extensions for depth and complexity:	Access (Resources and/or Process)	Expression (Products and/or Performance)
	N/A	Students may build a school map showing where their classroom map would be located
Critical Content:	 The available materials, tools and technology artists use to create works of art Ways that expressive features & characteristics as well as materials and tools can define creative outcome Use expressive features and characteristics to describe and create culturally informed art Compare and contrast works of art across time and cultures Describe how intended meaning and purpose for a work of art is dependent on culture 	
Key Skills:	Use expressive features and characteristics to describe culturally informed art.	
Critical Language:	Culture, map elements, symbols, attributes, geography, elements and principles in art, traditions, purpose, intention, characteristics, traditions, function	

Learning Experience # 4

The teacher may review the differences and similarities between cartographic and artistic rendering of maps so that students

can explore how accuracy, interpretation and "artistic license" might inform a map maker's decisions.		
Generalization Connection(s):	Culture and historical traditions inform themes found in works of art The availability of materials, tools and technology can determine perceived value in cultural works of art	
Teacher Resources:	Various room map examples: existing school/location map examples using symbols https://docs.google.com/file/d/080UgKNRmwOk6cGxxdGN1b2JSQTg/edit?pli=1 (Interview with CO Map artist) Personal Geographies: Explorations in Mixed-Media Mapmaking-Jill K. Berry From Here to There: A Curious Collection-Hand Drawn Map Association An Atlas of Radical Cartography-Avery Gordon The Map Book-Peter Barber Strange Maps: An Atlas of Cartographic Curiosities —Frank Jacobs Map Art Lab: 52 Exciting Art Explorations in Mapmaking, Imagination, and Travel (Lab Series) — Jill K. Berry You Are Here: Personal Geographies and Other Maps of the Imagination-Katharine Harmon The Map As Art: Contemporary Artists Explore Cartography-Katharine Harmon, The Art of the Map: An Illustrated History of Map Elements and Embellishments- Dennis Reinhartz On the Map: A Mind-Expanding Exploration of the Way the World Looks- Simon Garfield	

Colorado reacher-Additored Sample Instructional Offic		
	Maps of the Imagination: The Writer as Cartographer- Peter Turchi	
	http://www.imagekind.com/art/stunning/maps/artwork-on/fine-art-prints?gclid=CPOpnK6q0bwCFQtgMgodu2QAoA -(Site with	
	images of Map Art)	
	http://www.youtube.com/watch?v=Otc15CP2gFk (YouTube video illustrating a classroom's map making process and activity)	
	http://artsintegration.perpich.mn.gov/unit-plans/personal-geographies (Perpich Center 4th Grade Personal Geography Unit)	
Student Resources:	N/A	
Assessment:	Students will create an artistic rendering of a map of the school (or another location) important resources and facilities. (For example, the cafeteria might be represented as a pizza, the gym as a large basketball, the library as a swirling tornado of words and letters—all connected by footprints). Students will add reflections to their journals around the pros and cons to map creation between the two styles (traditional and artistic rendering) http://www.abcteach.com/free/p/port 26pt line story.pdf (Blank, lined paper with room for illustrations/visuals-great for journal entries)	
Differentiation:	Access (Resources and/or Process)	Expression (Products and/or Performance)
(Multiple means for students to access	http://www.pinterest.com/emilylucas/classroom-maps/	Students may fill in details a pre-drawn map
content and multiple modes for student to express understanding.)	(Pinterest site with classroom maps ideas)	
Extensions for depth and complexity:	Access (Resources and/or Process)	Expression (Products and/or Performance)
	N/A	Students may create a treasure map version of the location map to guide the reader to a specific area.
Critical Content:	Cultural elements related to maps	•
	Styles and motifs (repetitive patterns) found in maps	
	Expressive features and characteristics of art	
	Examples of symbolic representation in maps	
Key Skills:	Use expressive features and characteristics to describe culturally informed art.	
Critical Language:	Culture, attributes, geography, elements and principles in art, traditions, purpose, intention, characteristics, traditions, function, cartography, artistic license	

Learning Experience #5

The teacher may use several maps of the same place so that students can understand how maps can be used to tell different stories.

Generalization Connection(s):	Culture and historical traditions inform themes found in works of art
Teacher Resources:	Various maps of Colorado that tell different cultural and/or historical stories about the state: http://www.cospringsrealestatenews.com/relocating-to-colorado-springs-colorado/ (1903 Colorado Railway map) http://www.native-languages.org/colorado.htm (Map of original locations of Native American tribes in Colorado) http://csfs.colostate.edu/pages/forest-types.html (Map of Colorado Forest types)

	https://docs.google.com/file/d/0B0UgKNRmwOk6cGxxdGN1b2JSQTg/edit?pli=1 (Interview with CO Map artist) http://geography.mrdonn.org/mapsymbols.html (Site with map symbol resources) http://frog.calderstones.co.uk/user/74/72491.ppt (Power Point for ideas on creating a pirate treasure map)	
Student Resources:	Maps, origin labels information	
Assessment:	Students will pick a region of the state (or another state) and research at least two ways to tell a story about that region. (e.g., rural region-agriculture and historical trails; urban region-population and cultural sites) http://www.abcteach.com/free/p/port_26pt_line_story.pdf (Blank, lined paper with room for illustrations/visuals-great for journal entries) http://www.nationalatlas.gov/printable/images/pdf/reference/pagegen_co.pdf (Printable Colorado Map) http://www.waterproofpaper.com/printable-maps/colorado.shtml (Various downloadable Colorado map versions)	
Differentiation: (Multiple means for students to access content and multiple modes for student to express understanding.)	Access (Resources and/or Process)	Expression (Products and/or Performance)
	http://www.enchantedlearning.com/usa/states/colorado/ (Colorado map resources)	Students may add details to an existing map using specific symbol image cards
Extensions for depth and complexity:	Access (Resources and/or Process)	Expression (Products and/or Performance)
	https://www.superteachertools.net/speedmatch/ (online tool for creating a Speed Match game)	Students may create a matching game between a symbol and its meaning
Critical Content:	 Ways that expressive features & characteristics of art (i.e., pattern, symbols) are employed with artistic intent The available materials, tools and technology artists use to create works of art 	
Key Skills:	 Identify key art tools, materials, and technologies employed by map makers and artists Compare and contrast maps 	
Critical Language:	Geography, biome, continent, natural resources, origin, label, symbol, map elements	

Learning Experience # 6

The teacher may brainstorm multiple uses of maps so that students can begin to explore how visual cues and symbols on a map tell a story and can be translated into understanding about the place described by the map.

tell a story and can be translated into understanding about the place described by the map.		
Generalization Connection(s):	Culture and historical traditions inform themes found in works of art	
Teacher Resources:	http://www.artssmart.sa.edu.au/files/links/Unit 3 Storytelling throug.pdf (PDF Lesson on Storytelling through Key Images or Symbols) https://docs.google.com/file/d/0B0UgKNRmwOk6cGxxdGN1b2JSQTg/edit?pli=1 (Interview with CO Map artist) http://www.cde.state.co.us/coarts/artsinaction (Open source Colorado Map artwork) http://geography.mrdonn.org/mapsymbols.html (Site with map symbol resources) http://frog.calderstones.co.uk/user/74/72491.ppt (Power Point for ideas on creating a pirate treasure map)	
Student Resources:	Maps, origin labels information	

Assessment:	Students will use the maps created in Learning Experience #5 and tell a narrative about each map (can also use the two maps together to tell a combined narratives about the region). http://www.abcteach.com/free/p/port 26pt line story.pdf (Blank, lined paper with room for illustrations/visuals-great for journal entries) http://www.nationalatlas.gov/printable/images/pdf/reference/pagegen co.pdf (Printable Colorado Map) http://www.waterproofpaper.com/printable-maps/colorado.shtml (Various downloadable Colorado map versions)	
Differentiation:	Access (Resources and/or Process)	Expression (Products and/or Performance)
(Multiple means for students to access content and multiple modes for student to express understanding.)	http://www.enchantedlearning.com/usa/states/colorado/ (Colorado map resources)	Students may add details to an existing map using specific symbol image cards
Extensions for depth and complexity:	Access (Resources and/or Process)	Expression (Products and/or Performance)
	https://www.superteachertools.net/speedmatch/ (online tool for creating a Speed Match game)	Students may create a matching game between a symbol and its meaning
Critical Content:	 Ways that expressive features & characteristics of art (i.e., pattern, symbols) are employed with artistic intent The available materials, tools and technology artists use to create works of art 	
Key Skills:	 Identify key art tools, materials, and technologies employed by map makers and artists Compare and contrast maps 	
Critical Language:	Geography, biome, continent, natural resources, origin, label, symbol, map elements	

Learning Experience #7

The teacher may bring in images of artwork and artistic maps that tell stories (personal geographies) about the artist or subject so that students can begin considering the ways in which their personal stories could be told visually.

30 that students can begin considering the ways in which their personal stories could be told visually.		
Generalization Connection(s):	Changing cultural traditions often give rise to new forms of artistic expression	
Teacher Resources:	Quiet Art- Mark Kashman Personal Geographies: Explorations in Mixed-Media Mapmaking-Jill K. Berry Map Art Lab: 52 Exciting Art Explorations in Mapmaking, Imagination, and Travel (Lab Series) – Jill K. Berry You Are Here: Personal Geographies and Other Maps of the imagination-Katharine Harmon Maps of the Imagination: The Writer as Cartographer- Peter Turchi https://risd.digication.com/kristenpickell/4th Grade Personal Geography Books1 (Site on creating 4th grade personal geography books) http://www.imagekind.com/art/stunning/maps/artwork-on/fine-art-prints?gclid=CPOpnK6q0bwCFQtgMgodu2QAoA –(Site with images of Map Art) http://www.youtube.com/watch?v=HXT-aQhiaac (You Tube Book Review of Personal Geography Scrapbook)	

	https://risd.digication.com/kristenpickell/4th Grade Personal Geography Books1 (Site on creating 4th grade personal geography books) https://risd.digication.com/kristenpickell/Art 1E Foundation Studies (Site with lesson plan on creating personal geography self-portraits)	
Student Resources:	Paper, pencil, Images of personal geographies	
Assessment:	Students will choose one or two (or more) images/symbols that they personally identify with. Students will continue to use reflective journaling to note why and how these images/symbols tell their story. http://www.abcteach.com/free/p/port 26pt line story.pdf (Blank, lined paper with room for illustrations/visuals-great for journal entries)	
Differentiation:	Access (Resources and/or Process)	Expression (Products and/or Performance)
(Multiple means for students to access content and multiple modes for student to express understanding.)	https://quizlet.com/create-set (Site for creating flash cards)	Students may tell a personal story using flash card images.
Extensions for depth and complexity:	Access (Resources and/or Process)	Expression (Products and/or Performance)
	https://risd.digication.com/kristenpickell/4th Grade Personal Geography Books1 (Site on creating 4th grade personal geography books)	Students may create a personal geography book
Critical Content:	 Ways that expressive features & characteristics of art (i.e., pattern, symmetry, organic shapes) are employed with cultural intent Examples of how a culture can affect another culture's artistic development The available materials, tools and technology artists use to create works of art 	
Key Skills:	 Identify key artists employing specific cultural traditions. Compare and contrast works of art across time and cultures Describe how the intended meaning and purpose for a work of art is dependent on culture. 	
Critical Language:	Traditional, contemporary, compare/contrast, folk art, personal geography, visual story telling	

laarning	Fynerience	# 0	

The teacher may model a personal mapping self-portrait (e.g., their cultural and environmental influences) so that students can determine the primary topic for their own personal story telling. (i.e., what story they want to tell about themselves).

determine the primary topic for their own personal story telling. (i.e., what story they want to tell about themselves).	
Generalization Connection(s):	Culture and historical traditions inform themes found in works of art Changing cultural traditions often give rise to new forms of artistic expression
Teacher Resources:	Quiet Art- Mark Kashman Personal Geographies: Explorations in Mixed-Media Mapmaking-Jill K. Berry Map Art Lab: 52 Exciting Art Explorations in Mapmaking, Imagination, and Travel (Lab Series) –Jill K. Berry You Are Here: Personal Geographies and Other Maps of the imagination-Katharine Harmon

	•	
	Maps of the Imagination: The Writer as Cartographer- Peter Turchi https://risd.digication.com/kristenpickell/4th_Grade_Personal_Geography_Books1 (Site on creating 4th grade personal geography books) https://www.youtube.com/watch?v=HXT-aQhiaac (You Tube Book Review of Personal Geography Scrapbook) https://www.youtube.com/watch?v=55ZblCrc6Ng (You Tube video of a Personal Geography Scrapbook) https://risd.digication.com/kristenpickell/4th_Grade_Personal_Geography_Books1 (Site on creating 4th grade personal geography books)	
Student Resources:	N/A	
Assessment:	Students will develop an artistic rendering of a map that visually represents their home town. Students will continue reflective journals by adding personal attributes and ideas to convey in a personal map self-portrait. http://www.abcteach.com/free/p/port_26pt_line_story.pdf (Blank, lined paper with room for illustrations/visuals-great for journal entries)	
Differentiation:	Access (Resources and/or Process)	Expression (Products and/or Performance)
(Multiple means for students to access content and multiple modes for student to express understanding.)	SCAMPER: www.litemind.com/scamper/- creativeproblemsolvingwithscamper TAB studio breakout learning centers by attributes	Students may construct a list of attributes by using an attribute guide to use in their personal geography self-portrait
Extensions for depth and complexity:	Access (Resources and/or Process)	Expression (Products and/or Performance)
	N/A	Students may use the <u>SCAMPER</u> technique to transform a idea into a visual image
Critical Content:	 Examples of how a culture can affect another culture's artistic development Ways that expressive features & characteristics of art (i.e., pattern, symmetry, organic shapes) are employed with cultural intent The available materials, tools and technology artists use to create works of art Ways that expressive features & characteristics as well as materials and tools can define creative outcome. 	
Key Skills:	 Create art using materials and techniques necessary to convey an intended meaning/purpose. Use expressive features and characteristics to describe and create culturally informed art Use informed decision making in choosing the types of materials for art making 	
Critical Language:	Attributes, category, material, influence, artistic development, pattern, symmetry, region, organic shapes	

Learning Experience # 9

The teacher may use sample shapes/outlines (e.g., heart, hand, head) so that students can begin exploring how the boundary/shape can act as a metaphor for their personal story topic (e.g., family move/might use feet, loss of a loved one/might use heart).

Generalization Connection(s): Culture and historical traditions inform themes found in works of art	Generalization Connection(s):	Culture and historical traditions inform themes found in works of art
---	-------------------------------	---

Teacher Resources:	http://www.sparklebox.co.uk/thumbs271-275/sb275prev.html#.U3JfaZjnbZ4 (Body shapes templates) http://inspired-everyday.blogspot.com/2012/06/my-personal-geography.html (Head map image) http://h5inc.wordpress.com/2011/03/15/two-personal-geographies-of-education-and-one-awesome-painting/ (Heart map image)	
Student Resources:	Blank text panels, pencils, laptops	
Assessment:	Students will create a personal map image that incorporates their personal story into a map outline/boundary that symbolically represents their story. http://www.abcteach.com/free/p/port_26pt_line_story.pdf (Blank, lined paper with room for illustrations/visuals-great for journal entries)	
Differentiation:	Access (Resources and/or Process)	Expression (Products and/or Performance)
(Multiple means for students to access content and multiple modes for student to express understanding.)	N/A	Students may verbally narrate their text panel
Extensions for depth and complexity:	Access (Resources and/or Process)	Expression (Products and/or Performance)
	N/A	N/A
Critical Content:	 Ways that expressive features & characteristics of art (i.e., pattern, symmetry, organic shapes) are employed with cultural intent Narrative and expository writing strategies 	
Key Skills:	 Use expressive features and characteristics to describe and create culturally informed art Create art using materials and techniques necessary to convey an intended meaning/purpose Accurately describe art elements at grade level Describe how the intended meaning and purpose is dependent on culture 	
Critical Language:	Purpose, attributes, function, artist statement, text panel, culture	

Learning Experience # 10

The teacher may model the process of writing a text panel so that students can begin to understand how translate a personal narrative into a visual representation.

•	
Generalization Connection(s):	Culture and historical traditions inform themes found in works of art
Teacher Resources:	Teacher Modeled Text panel: Emphasize writing skills and incorporate visual literacy regarding purpose/ function of mask such as: is it traditional or contemporary? What are the attributes and/or categories? What is the origin? Is it related to a specific cultural, tradition or time period? http://www.slideshare.net/HelenHales/writing-effective-museum-text-8243677 (How to write effective museum text) http://www.nikihow.com/Write-an-Artist-Statement (Writing an Artist Statement) http://www.nwnbc.ca/programs/downloads/exhibit_text.ndf (Guide for writing exhibit text and labels)

Student Resources:	Blank text panels, pencils, laptops	
Assessment:	Students will share reflections of their personal map and the process in creating the self-portrait through presenting their final text panel to the class. Teachers may incorporate basic peer review comments, celebrations and questions to determine clarity and detail of the descriptions within the text panel http://www.abcteach.com/free/p/port_26pt_line_story.pdf (Blank, lined paper with room for illustrations/visuals-great for journal entries) http://www.readwritethink.org/classroom-resources/printouts/double-entry-journal-30660.html (Basic double entry journal graphic organizer to include artist and peer/viewer reflections)	
Differentiation:	Access (Resources and/or Process)	Expression (Products and/or Performance)
(Multiple means for students to access content and multiple modes for student to express understanding.)	N/A	Students may verbally narrate their text panel.
Extensions for depth and complexity:	Access (Resources and/or Process)	Expression (Products and/or Performance)
	N/A	N/A
Critical Content:	 Ways that expressive features & characteristics of art (i.e., pattern, symmetry, organic shapes) are employed with cultural intent Narrative and expository writing strategies 	
Key Skills:	 Use expressive features and characteristics to describe and create culturally informed art Create art using materials and techniques necessary to convey an intended meaning/purpose Accurately describe art elements at grade level Describe how the intended meaning and purpose is dependent on culture 	
Critical Language:	Purpose, attributes, function, artist statement, text panel, culture	